

Lincoln Street Phase II Improvement Project

Public Presentation II:

Concept Design

September 21, 2017





Agenda

- Introductions
- Review Project Schedule
- Concept Plans
 - Commercial Area/Train Station
 - School Zone
 - Residential Area
- Q&A

Anticipated Project Schedule

June 2017 Public Input Meeting I

July/Aug 2017 Conceptual Design

Sept 2017 Public Meeting II:

Conceptual Design Presentation

Sept – Dec 2017 Final Design

February 2018 Bid Project

April – Dec 2018 Construction

Complete Street Design Standards

Complete Streets are designed for everyone.

They enable safe access for all users of all ages and physical abilities including:

- pedestrians
- bicyclists
- motorists
- service vehicles
- transit riders





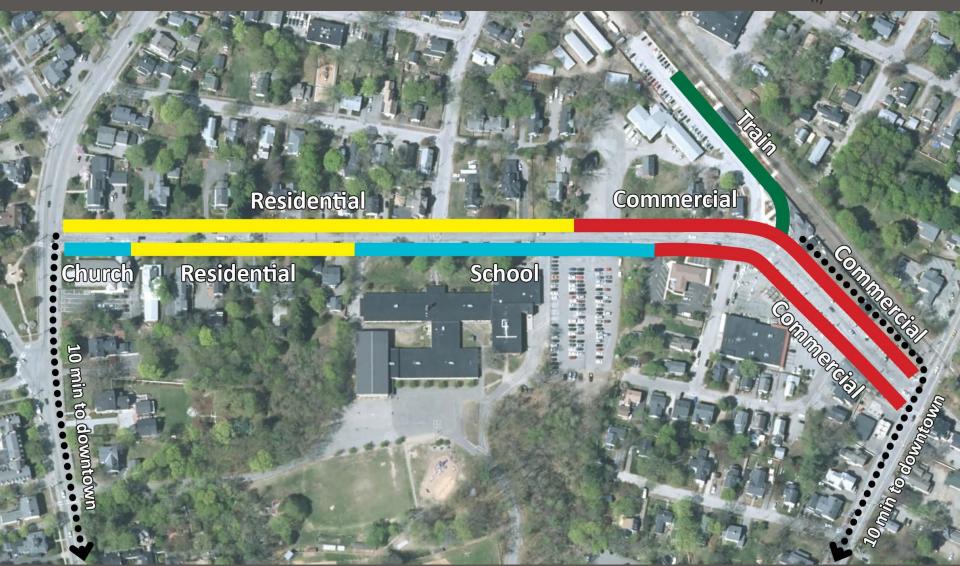


Lincoln Street

PHASE II PROJECT AREA

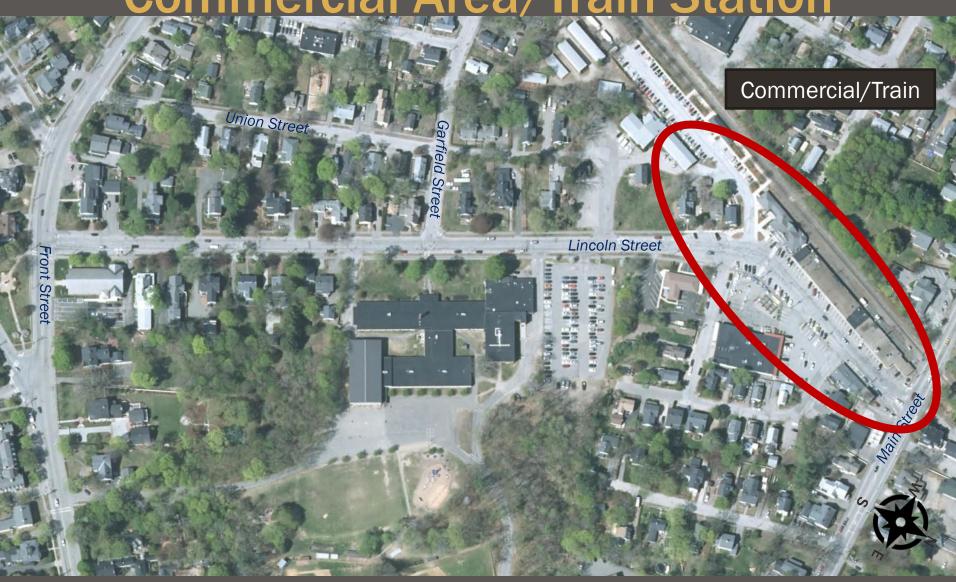
Corridor Character






Issues and Opportunities:

Commercial Area/Train Station



Commercial / Train

- Main Street Intersection
- Burnham Building Shops and Services
- Historic station/Gerry's
- American Legion
- Arjay's Ace Hardware
- Tremont Street Intersection



Commercial Area

- Pedestrian comfort and safety
- ADA compliance
- Lack of site amenities
- Storefront visibility/curb appeal







Commercial Area

- Long Crosswalk
- Delivery vehicles





Train Station Gateway

- Visitors' first impression of Exeter
- Sign clutter/ wayfinding
- PedestrianConnections
- COAST Bus









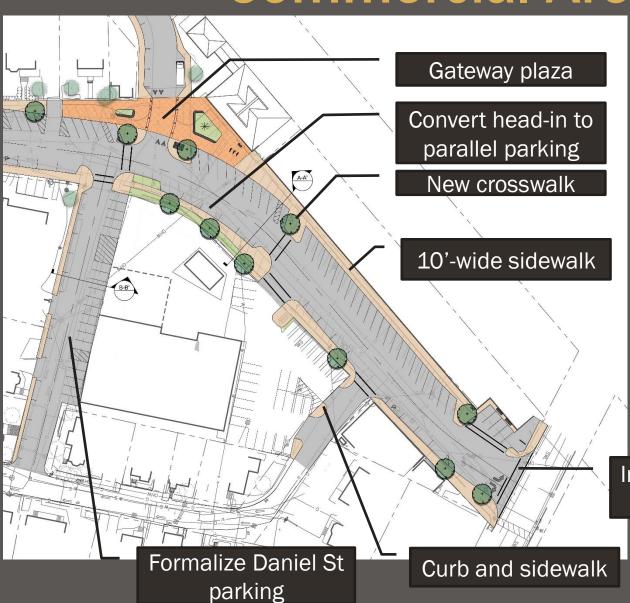
Daniel Street

- Parking areas not clearly defined
- Overflow train station parking
- No sidewalks





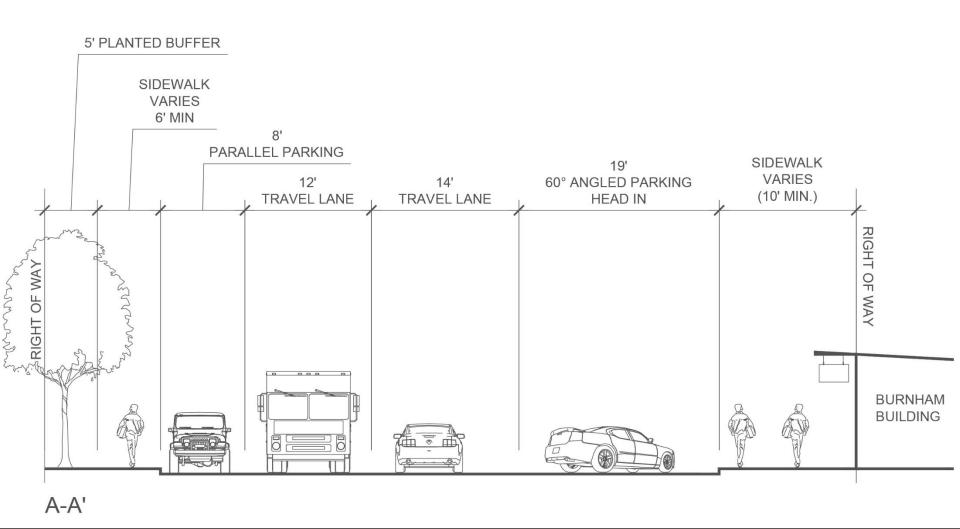
Commercial Area



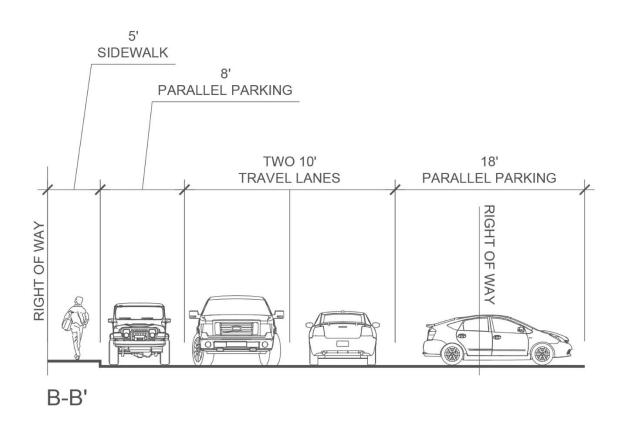
Improve sight lines
And geometry



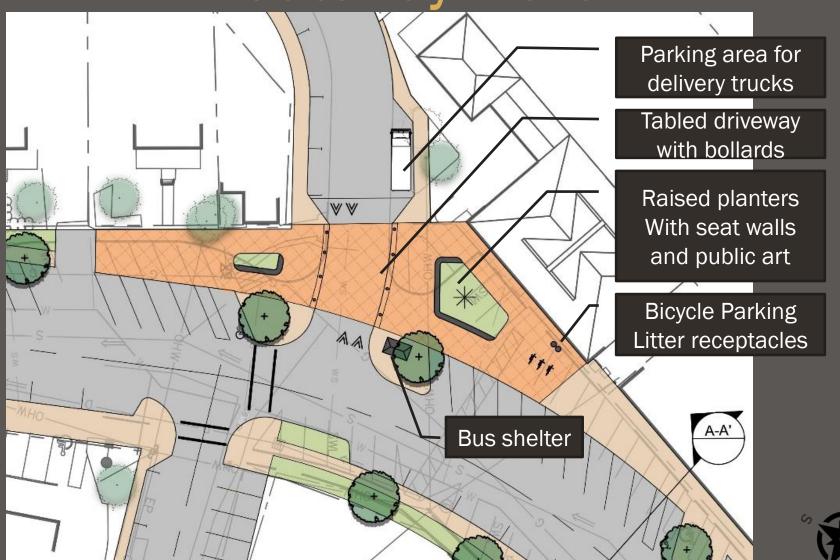
Lincoln Street Cross Section



Daniel Street Cross Section



Gateway Plaza



Train Station Gateway





Issues and Opportunities: School Zone



School Zone


- Garfield StreetCrossing
- School drop-off and pick-up/ busses
- StormwaterManagement



School Zone



Drainage Issues



Green Infrastructure Opportunity



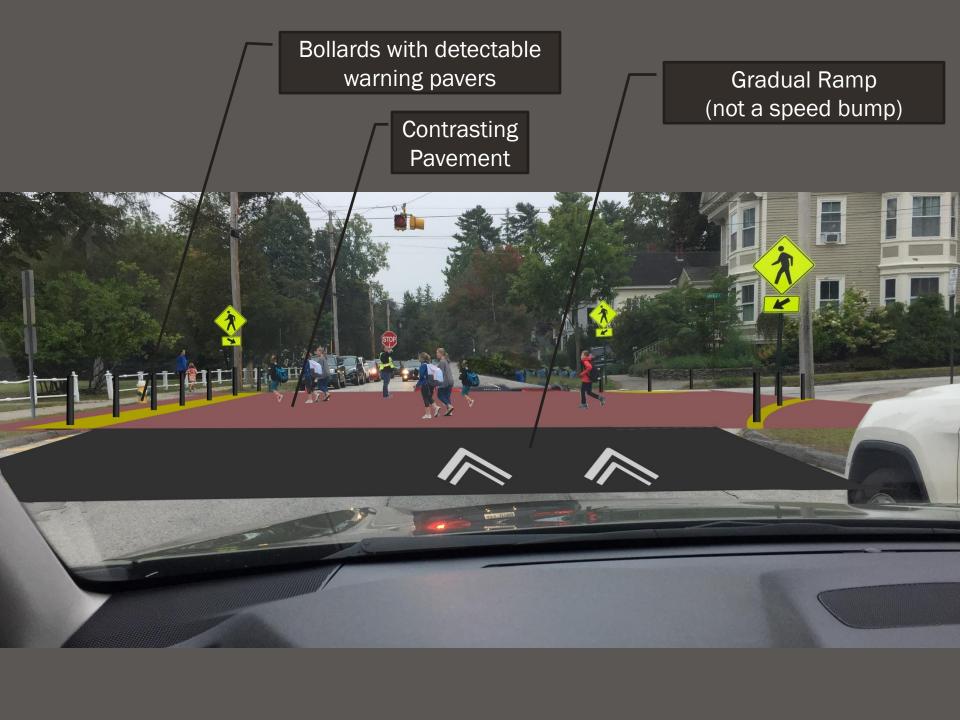


Lincoln Street School Crossing



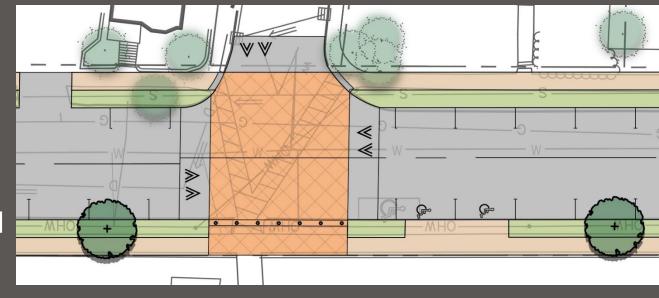
What is a tabled crosswalk?





What is a tabled crosswalk?

- Slows Traffic
- Improve visibility of crosswalk and pedestrians
- Provides more separation between cars and crossing pedestrians



Issues and Opportunities: Residential Area

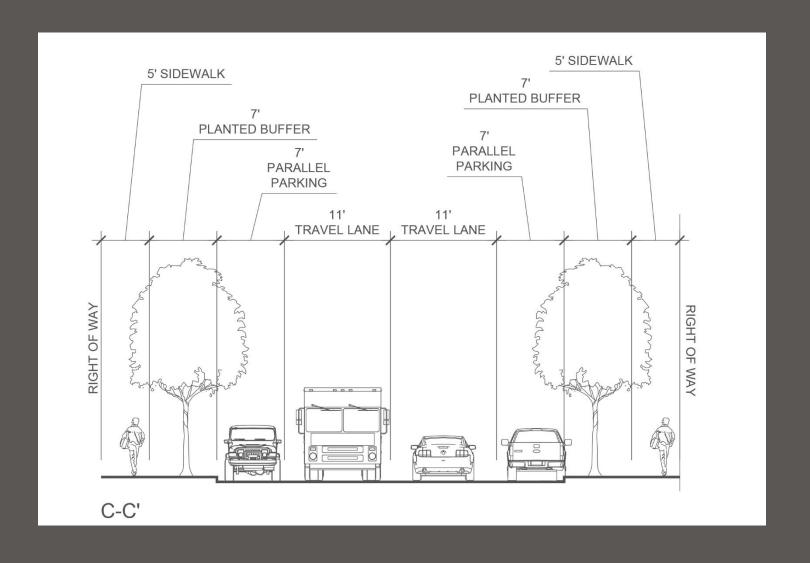


Residential Area



- Street Trees
- Front Street Intersection

Street Trees-Residential Zone

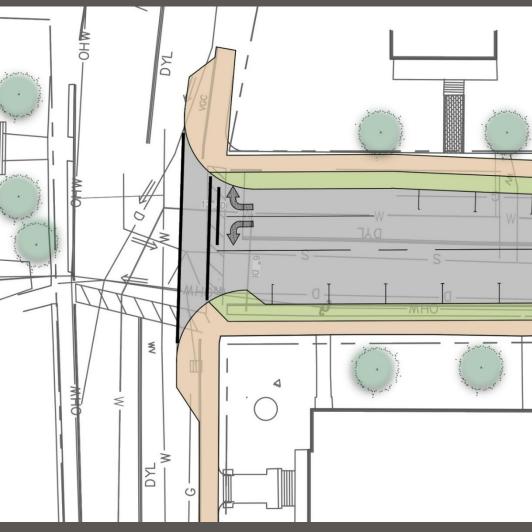


Street Tree Replacement



Front Street Intersection





Bicycle Facilities

- Sharrows
- Bike Racks



Parking Counts

Lincoln Street Phase II Existing Parking Spaces CMA #1069 | Town of Exeter Formalized Non-Formalized Angled Parallel Perp Handicap Parallel Total Street Lincoln 63 7 72 155 0 Daniel 0 0 0 10 10

Proposed Parking Spaces CMA #1069 | Town of Exeter Formalized

	Formalized				
Street	Angled	Parallel	Perpendicular	Handicap	Total
Lincoln	38	105	0	6	149
Daniel	0	11	20	0	31

Lincoln Street Phase II

Total 165 Total 180

Q & A

